# BLUEWAY TRAIL GUIDEBOOK



This Blueway Trail Guidebook is an introduction to the outdoor recreation resources and waterfront communities along the Oswegatchie River in New York's North Country. It includes three sections:

- <u>About the Blueway Trail</u>: An introduction to the Oswegatchie River and its recreation opportunities;
- <u>Stops Along the River</u>: A description of the Blueway Trail's North Country communities, highlighting attractions to help plan your trip; and
- <u>Visitor Services</u>: A listing of things like places to stay, restaurants and general stores to ensure a comfortable stay.

The guidebook welcomes you to experience the serene wilderness and rural lifestyle that define the Oswegatchie River Blueway Trail.

Funding for the Guidebook provided by: St. Lawrence River Valley Redevelopment Agency

Special Thanks to: Barbara Lashua, Mayor, Village of Heuvelton Village of Heuvelton Andrea Smith, Planning & Community Development Director, City of Ogdensburg





# Swegatchie River Blueway Trail Guidebook

# Inside the Guidebook



The Oswegatchie River

About the Blueway Trail	3
The Oswegatchie River	
Mapping the Blueway Trail	
Stops Along the River	13
North Country Communities	
Ogdensburg	
Heuvelton & Rensselaer Falls	20
Gouverneur	22
Edwards & Harrisville	24
Cranberry Lake	
Visitor Services	29
Business Directories	30
Communities	
Hospitals	<b>17</b> 4
Places to Stay	
Restaurants	
Shops	
Fourism Websites	37

The Oswegatchie River Blueway Trail invites you to come spend the day paddling along the river and exploring the outdoors of New York's North Country.

2

# BLUEWAY TRAIL

# About the Blueway Trail

The Oswegatchie River Blueway Trail connects and supports recreation along the River. The trail follows the River as it flows quietly through flatwater, trips through rapids and cascades over dams and falls. Experience the Oswegatchie from the water and be rewarded with views you won't see from a car. Leave behind the busy streets for a voyage into the true North Country.

# The Oswegatchie River

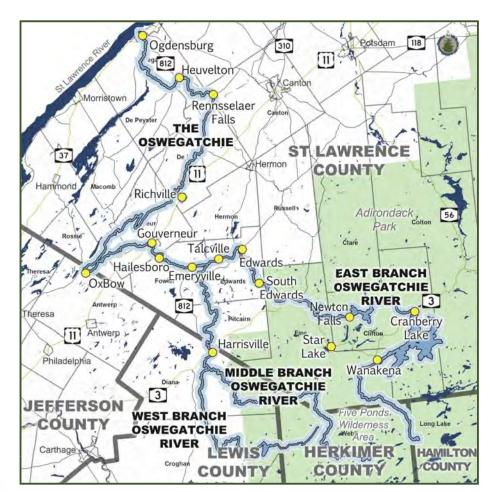
Winding through pristine wilderness areas, farmers' fields and historic communities, the Oswegatchie River provides a glimpse into life in the North Country. Here you can reconnect with the raw beauty of nature. A place where your compass is your guide and you can see the stars at night.

# About the River

The Oswegatchie River covers approximately 450 miles and flows north from its headwaters in the Adirondacks to the City of Ogdensburg where it empties into the St. Lawrence River. The elevation of the River and its watershed ranges from 2,503 to 239 feet above sea level. With areas of flatwater and whitewater, the Oswegatchie River has an array of water-based recreation opportunities.

Refer to the back cover for a Regional Context Map

swegatchie River



Oswegatchie River Blueway Trail Context Map

**BLUEWAY TRAIL** 

# **Outdoor Recreation**

Capturing your sense of adventure, the Oswegatchie River Blueway Trail offers abundant opportunities for outdoor recreation. The Trail is a destination for nature lovers and outdoor enthusiasts to enjoy a variety of activities including...

### Paddling

With flatwater and whitewater areas, the River offers a wide range of canoeing and kayaking trips for experienced and novice paddlers. Access to the River can be found on New York State Department of Environmental Conservation (DEC) Land and at specific boat launch locations.

#### Fishing

A variety of warmwater fish can be found in the Oswegatchie River including large and small mouth bass, northern pike, pan fish, brook trout and splake. Check with the New York State DEC for fishing license information (www.dec. ny.gov)

#### Boating

In the flatwater areas of the Oswegatchie River, visitors can enjoy motorized and non-motorized boating excursions.

### Camping

No outdoor retreat is complete without a chance to sleep under the stars. Throughout the Blueway Trail there are several types of camping facilities available including campgrounds, lean-tos and primitive campsites.

### Exploring

The River connects to hiking, biking, cross-country skiing, snowshoeing and snowmobiling trails for a complete water and land expedition into the North Country.

# Mapping the Blueway Trail

All along the Blueway Trail are opportunities for outdoor recreation that will make your journey into the North Country a memorable one. The four Blueway Trail Area Maps shown in this chapter identify the outdoor recreation facilities and attractions to help plan your trip.

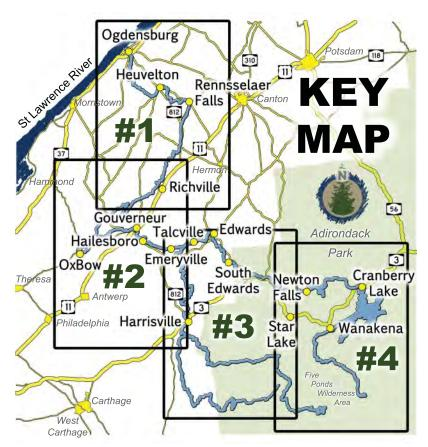
# Key Map

The Blueway Trail is divided into four Area Maps that detail the outdoor recreation facilities and attractions along and around the Oswegatchie River. Each map is numbered and corresponds to the numbered rectangles on the adjacent key map.

# Additional Resources

For more detailed paddling and hiking maps, the New York State DEC has extensive trail and fishing guides. See the map collection and interactive mapping tool on the DEC website (www. dec.ny.gov). Also available on the DEC website is information regarding hunting and fishing licenses. Other map sources that may be helpful are the US Geological Survey Topographical maps that show bodies of water and elevation

(www.usgs.gov).



# Safety First

When paddling on the river always be sure to wear a life jacket, scout the river for hazards before departing and follow other proper safety precautions. Additional hiking and paddling safety information can be found at www.dec.ny.gov

Each Blueway Trail Map highlights the following features:



# Rapids



Waterfalls



Campground

7







Primitive Campsite

Lean-to



Boat Launch (Motorized)



Trails ....



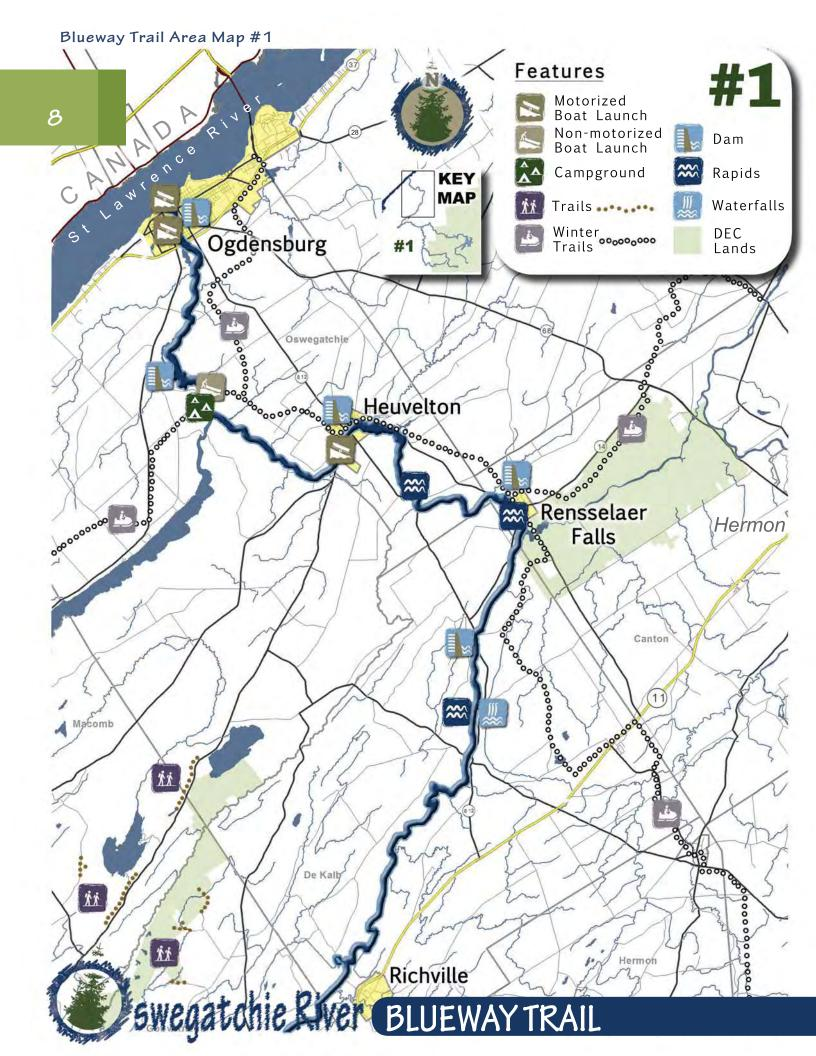
Boat Launch (Non-Motorized)

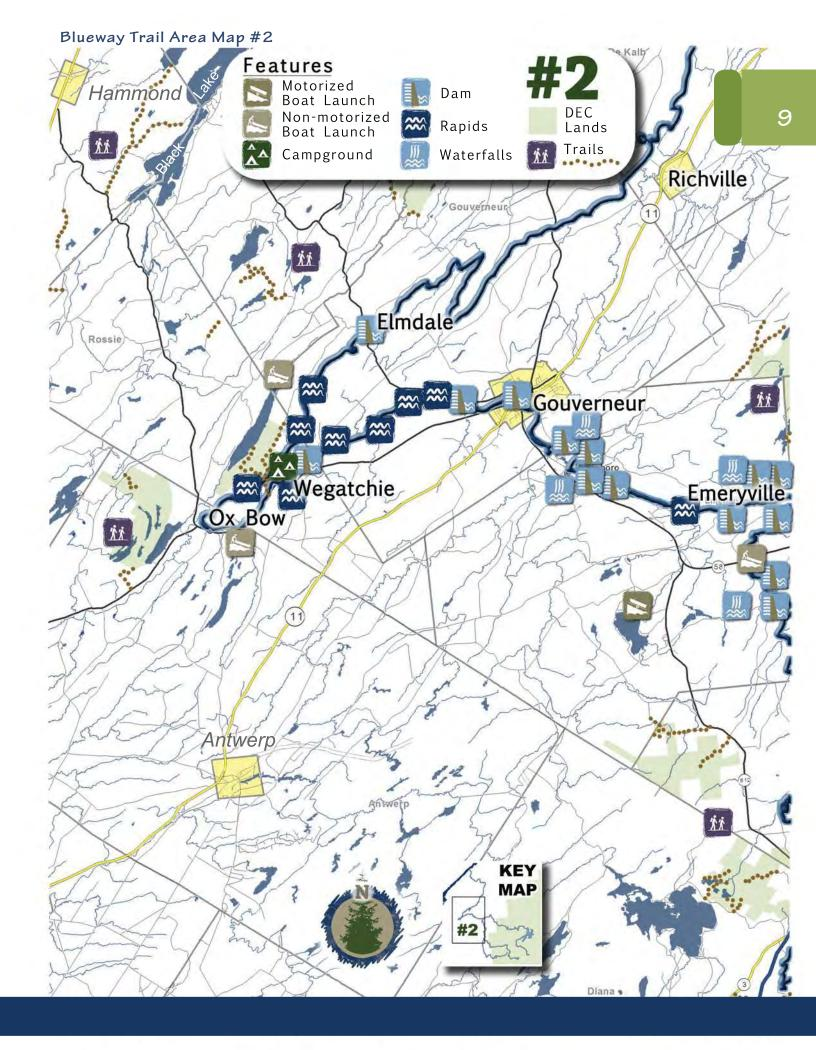


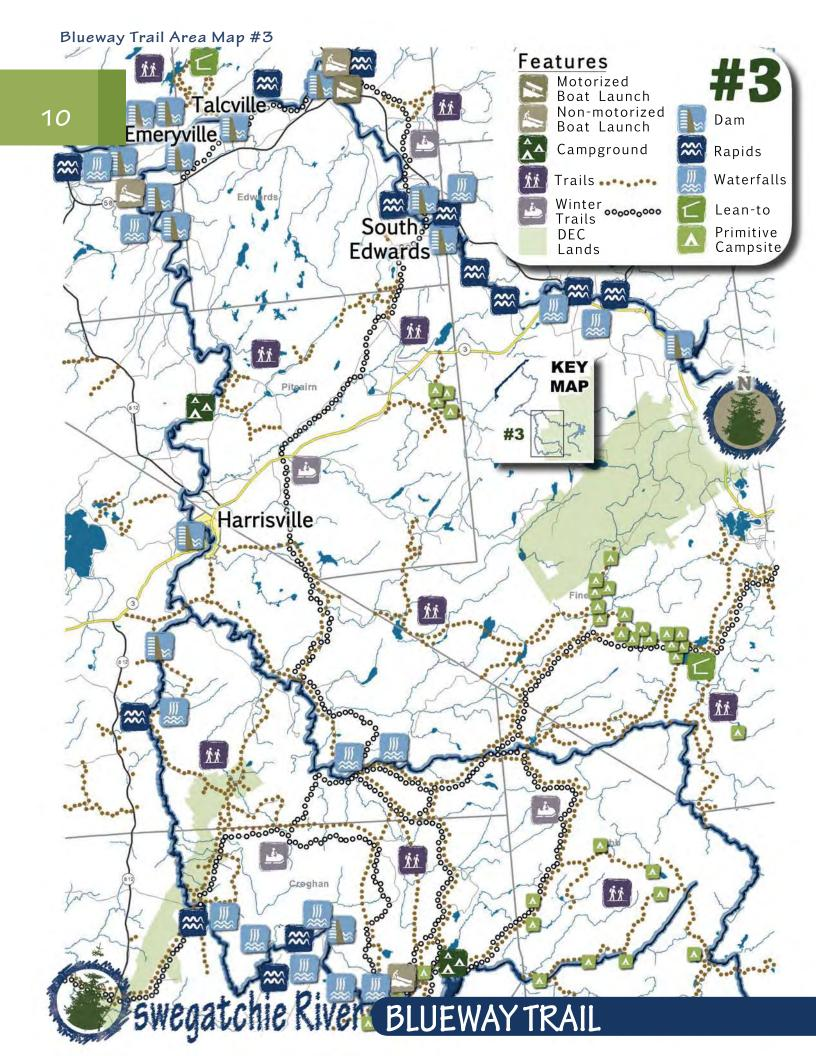


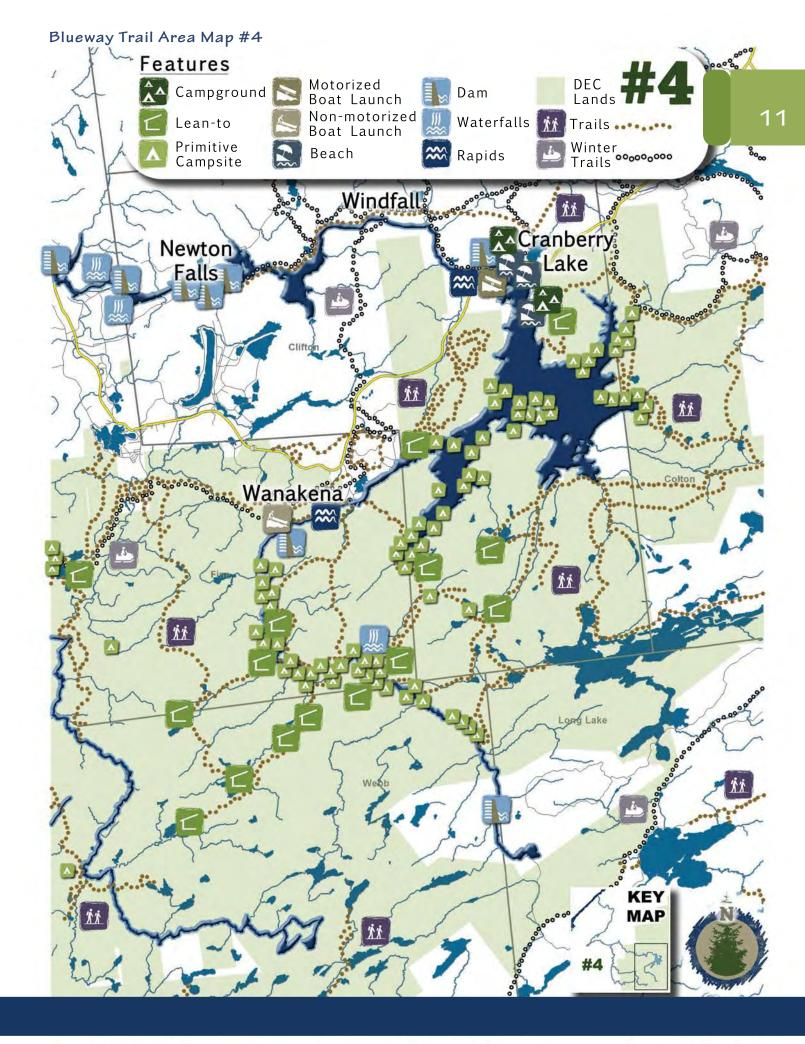



Winter 0000000 Trails











# Stops Along the River

As you meander through the North Country along the Oswegatchie River Blueway Trail you'll find unique attractions off the beaten path. The Blueway Trail reveals a variety of places to stop for a picnic, to see and experience authentic local heritage and culture or pick up some local goods in the area's small community hubs – all while enjoying the River's rustic charm.

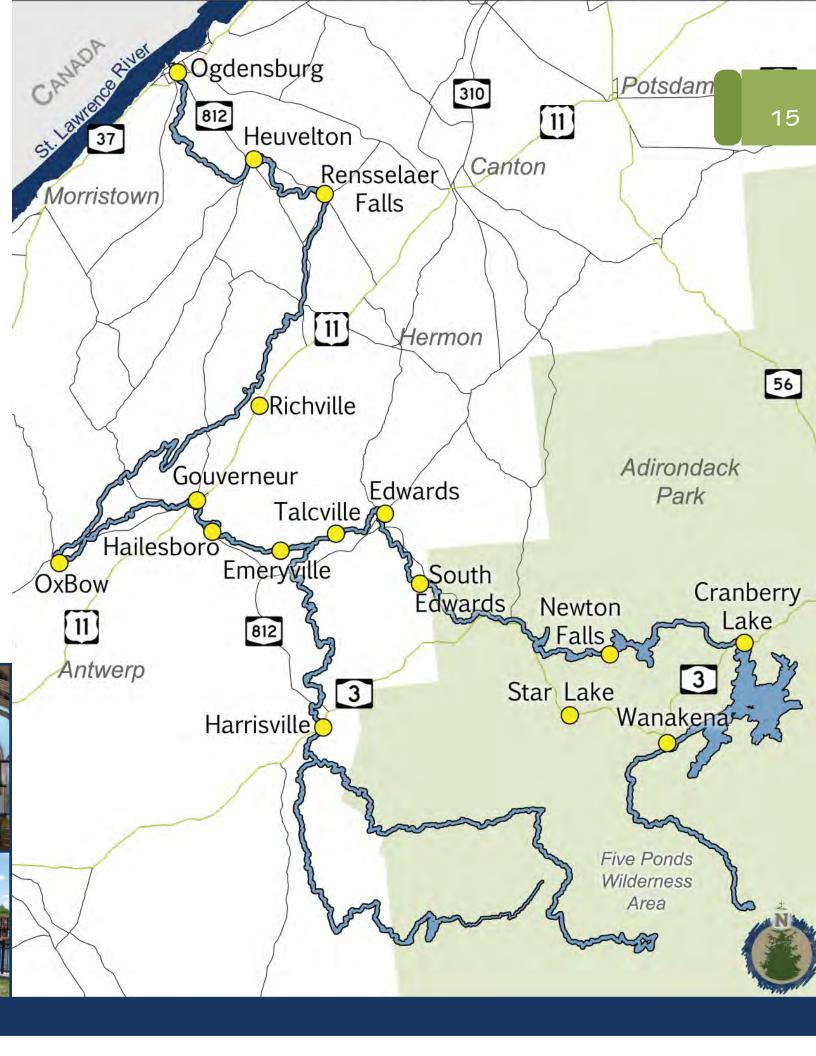
# North Country Communities

Located at the northern reaches of New York State, the Blueway Trail is characterized by its scenic qualities and isolated countryside. This area is also rich in cultural and industrial heritage reflecting its wealth of natural resources and position at the State's northern frontier. Today the Oswegatchie River is dotted with quaint North Country community hubs, the largest being the City of Ogdensburg and Village of Gouverneur.

The following section highlights primary stops along the Blueway Trail from the north at the City of Ogdensburg and traveling south to the River's headwaters in the Adirondacks.

Top Left: Horse and buggy traffic through Heuvelton Top Right: Edwards Opera House Bottom Left: Grand View Island Park in Harrisville Bottom Right: Maple City Trail in Ogdensburg





Fort La Présentation at Lighthouse Point

16

# Ogdensburg

At the mouth of the Oswegatchie River where it meets the St. Lawrence River, the City of Ogdensburg is the largest urban area along the Blueway Trail. Here you can gear up for your trip into the wilderness of the North Country, but first be sure to visit these key attractions...

#### Frederic Remington Art Museum

Showcasing an extensive collection Frederic Remington's artistic works and personal artifacts, the Frederic Remington Art Museum provides a great opportunity to learn about American art history. The museum is also home to Kid's Place at the Eva Remington Education Center, where children of all ages can take part in interactive art exhibits.

303 Washington St, Ogdensburg, NY 13669 (315) 393-2425 www.fredericremington.org

#### Fort de La Présentation

Located at Lighthouse Point, Fort de La Présentation is home to an historic monument and interpretive signs at a picturesque spot along the waterfront in Ogdensburg. The site is listed on the National Register of Historic Places.

Commerce St, Ogdensburg, NY 13669 (315) 394-1749 www.fort1749.org

#### Ogdensburg Public Library and Library Park

The Ogdensburg Public Library is set in a beautiful Victorian mansion that overlooks the outdoor amenities of the Library Park. During the summertime the park features concerts and weddings.

312 Washington St, Ogdensburg, NY 13669 (315) 393-4325 www.ogdensburgpubliclibrary.org

#### **Ogdensburg Command Performances**

The George Hall Auditorium is home to the Ogdensburg Command Performances, which presents professional touring productions for theater entertainment in the North Country.

1100 State St, Ogdensburg, NY 13669 (315) 393-2625 www.ilovetheatre.org Skyline View of Ogdensburg Photograph by P199



swegatchie River BLUEWAY TRAIL

Photograph from the St. Lawrence County Chamber of Commerce



### **Historic Places**

18

While walking along the streets of Ogdensburg you'll find a collection of historic resources including:

- Acker & Evans Law Office at 315 State Street
- Judge John Fine House at 422 State Street
- Liberty Park Historic District along Washington Street and Caroline Street
- New York State Arsenal at 100 Lafayette Street
- Ogdensburg Armory at 225 Elizabeth Street
- Oswegatchie Pumping Station on Mechanic Street
- US Customs House on North Water Street
- US Post Office at 431 State Street





**Bottom:** Ogdensburg Armory

Top: US Customs House

#### Maple City Trail

A walk along the Maple City Trail takes you on a 2.2-mile paved pathway that follows the banks of the Oswegatchie River. From here you can see different types of trees, aquatic plants and flowers. Many different creatures have been spotted here, including fox, beaver, mink and deer.

www.ogdensburg.org/facilities/facility/details/Maple-City-Trail-9

#### Eel Weir State Park

Just south of Ogdensburg along the Oswegatchie River amid towering oak and pine trees is the small charming Eel Weir State Park. The park features 38 campsites, showers, a picnic area with grills, pavilion and boat launches.

nysparks.com/parks/121/details.aspx

**Top:** Maple City Trail **Bottom:** Eel Weir State Park

swegatchie River BLUEWAY TRAIL





Photograph from the NYSDEC

## **Dobisky Visitors' Center**

A great resource for visitors and residents alike, the Dobisky Visitors' Center features a boater's lounge with showers and laundry facilities, meeting rooms, a large roofed outdoor deck, a kitchen area, food and beverage concession, and handicapped accessible restrooms.

100 Riverside Ave., Ogdensb<mark>urg,</mark> NY 13669 (315) 393-1980 www.ogdensburg.org/facilities/facility/details/Dobisky-Visitors-Center-8





Left: Statue at the Dobisky Visitors' Center Right: Trail at the Dobisky Visitors' Center Background: The Dobisky Visitors' Center

State Street in Heuvelton

# Heuvelton & Rensselaer Falls

The villages of Heuvelton and Rensselaer Falls feature rural community life. Surrounded by farmland, the villages are quaint community centers with authentically local attractions like general stores, public libraries and post offices.

#### Pickens General Store

Selling a little bit of everything, the Pickens General Store features local goods such as hand-crafted Amish products. Located in stately Italianate building listed on the National Register of Historic Places, the store is a community gathering spot. Check out the store website for a calendar of local concerts and workshops.

83 State Street, Heuvelton, NY 13654 (315) 344-7950 www.pickensgeneral.org

#### **Rensselaer Falls Historical Society Museum**

The Rensselaer Falls Historical Society Museum is located in the Rensselaer Falls Congregational Church, an historic building listed on the National Register of Historic Places. This semi-restored building houses a collection of local memorabilia.

218 Rensselaer Street, Rensselaer Falls, NY 13680

# River House Wares & Restoration

This unique shop features authentic materials for home restoration and a collection of cars and trucks.

Rensselaer Falls, NY 13680 (315) 344-8882 or (315) 344-7247 www.riverhousewares.com



River House Wares & Restoration

#### Fobare's Fruits & Fort Applewood

Just outside of Rensselaer Falls, Fobare's Fruits offers pick your own fruit and sells fresh produce, local goods, baked goods and snacks. Fobare's also features a Western themed children's playground called Fort Applewood offering familyfun activities.

180 Johnson Road, Rensselaer Falls, NY 13680 (315) 344-1207 fobaresfruits.com



20

WATER .



#### Indian Creek Nature Center

Within the Upper and Lower Lakes WMA is the Indian Creek Nature Center, an approximately 320-acre area with 7.9 miles of trails, including a boardwalk trail and overlook. During the spring and fall the Center offers guided nature programs.

habitats. It is divided into three zones (refuge, restricted use and public hunting areas). For handicapped visitors, the WMA provides accessible parking and a 600-foot-long trail. More information can be found at www.dec.ny.gov/outdoor/9325.html

Gouverneur

Gouverneur has been termed "Marble Village" for its concentration of marble structures and historic connection to the mining industry. With a traditional commercial main street that faces the Village Green, Gouverneur is a walkable community hub along the Oswegatchie River.



Life Savers

Monument

on the

Village

Green

11

East Main Street in Gouverneur

#### Village Green

22

A great place to stop in the Village of Gouverneur is the Village Green. Here you can view the Main Street establishments from a picturesque park setting. The park is the site of a monument to Edward John Noble who founded the Life Savers Candy Company in 1913. In honor of Noble, a giant package of Pep-O-Mint Life Savers adorns the Village Green. In the summer time the Green hosts a local Farmers' Market where you can pick up local seasonal produce.

Address: Between Church Street and East Main Street Gouverneur, NY 13642

#### Adirondack Toboggan Company Microbrewery

A Farm Brewery, the Adirondack Toboggan Company Microbrewery offers fresh ales in the company's year-round tasting room.

202 A West Main Street, Gouverneur, NY 13642 315.771.6313 www.adktoboggan.net

#### Gouverneur Museum

Located in a 1904 Victorian building, the Gouverneur Museum welcomes visitors year-round and provides free admission to the museum's three floors of exhibits that feature local historic artifacts.

30 Church Street, Gouverneur, NY 13642 (315) 287-0570 gouverneurmuseum.org

#### **Emerald Greens Golf Course**

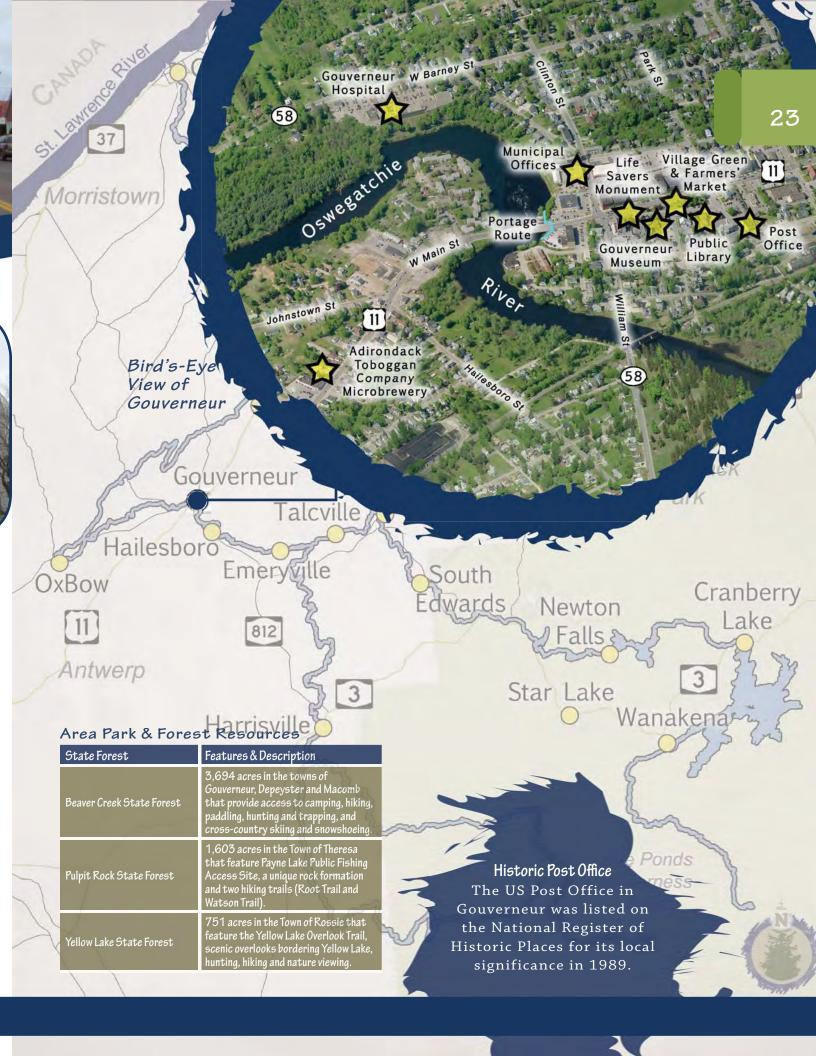
A family-owned golf course, Emerald Greens offers rolling terrain, a full bar and a comfortable restaurant.

1485 US-11, Gouverneur, NY 13642 (315) 287-4497 www.emeraldgreensgolfny.com

#### Gouverneur Country Club

The Gouverneur Country Club is a ninehole course with 18 tees set in a hilly landscape.

90 Country Club Road, Gouverneur, NY 13642 315-287-2130 gouverneurcountryclub.com



# Edwards & Harrisville

Edwards and Harrisville are small communities along the Oswegatchie River as it enters into more rugged terrain of the Blueway Trail. The former mining town of Edwards and the historic railway town of Harrisville are picturesque North Country stops as you journey into the wilderness.

#### **Grand View Island Park**

24

This extraordinary park is located on an island in the Oswegatchie River just outside the business area of Harrisville. The park offers picnic facilities and scenic overlooks.

On the Oswegatchie River in Harrisville, NY 13635

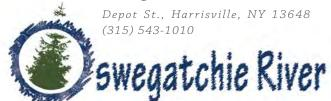
#### Edwards History Center

Located in a small building along Main Street, the Edwards History Center houses historical material and artifacts that concern the history of the Town of Edwards.

222 Main St., Edwards, NY 13635 edwardshistory.org

#### Town of Diana Historical Museum

The former Harrisville Train Depot is home to the Town of Diana Historical Museum, which provides historical information about Harrisville and the local small villages and towns.



Depot St., Harrisville, NY 13648 (315) 543-1010

#### Edwards Town Hall & Opera House

An architectural gem, the Edwards Town Hall is a nationally designated historic resource. Within the building is an Opera House where the Edwards Arts Council, Inc., holds live music events.

161 Main St., Edwards, NY 13635 www.edwardsartscouncil.org

Grand View Island Park in Harrisville

Bridge to Grand View Island Park

in Harrisville



#### Area Park & Forest Resources



# Cranberry Lake

Cranberry Lake in Wanakena

Photograph by Mwanner

The most wild and remote areas of the Adirondacks can be found around Cranberry Lake. Here you can disconnect from it all and enjoy the peacefulness of the North Country's wildlife and rugged terrain.



#### Wilderness Areas

A primary characteristic of this area is its secluded Adirondack wilderness areas including the 107,230-acre Five Ponds Wilderness Area and the 23,816acre Pepperbox Wilderness Area. Both support hiking, camping, canoeing and kayaking, fishing, hunting and trapping, cross-country skiing and snowshoeing and wildlife viewing. The Pepperbox Wilderness Area also features the 800-foot-long Sand Pond Accessible Trail.

<u>Five Ponds Wilderness Area</u>: www.dec.ny.gov/ lands/34719.html

<u>Pepperbox Wilderness</u>: www.dec.ny.gov/lands/39890. html

#### Cranberry Lake State Campground

A stunning location for outdoor enthusiasts, Cranberry Lake State Campground offers access to one of the largest lakes in the Adirondacks and provides a variety of modern amenities. The campground has 173 campsites and hot showers, flush toilets,

trailer dump station and

recycling center as well as a boat launch near the hamlet of Cranberry Lake, sand beach with bathhouse, amphitheater, fishing pier and a picnic area featuring tables, fireplaces and grills.

243 Lone Pine Rd, Cranberry Lake, NY 12927 (315) 265-3090 www.dec.ny.gov/outdoor/24460.html

#### C-F Municipal Golf Course & Driving Range

C-F Municipal Golf Course is a nine-hole municipal golf course with alternating tees.

State Hwy 3, Star Lake, NY 13690 (315)-848-3570 townoffine.org/content/Parks/ View/1

#### **Historic Places**

National Register of Historic Places structures here include Fine Town Hall, Main Street, Fine; Wanakena Presbyterian Church and the Wanakena Footbridge over the Oswegatchie River. The bridge was severely damaged by ice in January 2014 and efforts to rebuild it are underway. Wanakena Footbridge before the 2014 ice damage Photograph by Mwanner



Historic Postcard of the Oswegatchie River Dam in Ogdensburg



# Visitor Services

Whether it's a place to stay, a bite to eat or a quick supply run, visitor services are available all along the Blueway Trail. Information provided in this section includes:

- 🕨 Business Directories 🕨 Sh
- Communities
- Hospitals
- Places to Stay » Bed & Breakfasts
  - » Campgrounds
  - » Hotels
- Restaurants
  - (Organized by Location)
  - » Ogdensburg
  - » Heuvelton
  - » De Kalb
  - » Gouverneur
  - » Edwards & Harrisville
  - » Cranberry Lake

#### Shops

- » Convenience Stores
- » Dollar Stores
- » General Stores
- » Grocery Stores
- » Liquor Stores
- » Pharmacies
- » Specialty Stores
- » Sporting Goods Stores
- Tourism Websites

The historic Edwards Town Hall

30

## **Business Directories**

**Clifton-Fine Economic Development Corporation** 4078 State Highway 3. Star Lake, NY 13690 (315) 848- 3121 Ext. 306 Cliftonfineadk@gmail.com

**Greater Ogdensburg Chamber of Commerce** (315) 393-3620 www.ogdensburgny.com

### Greater Gouverneur Area Chamber of Commerce

214 East Main Street Gouverneur, NY 13642 (315) 287-0331 (315) 287-3694 www.gouverneurchamber.net

#### St. Lawrence County Chamber of Commerce

101 Main St., 1st Flr. Canton, NY 13617 1-877-228-7810 northcountryguide.com

# Communities

**City of Ogdensburg** 330 Ford Street Ogdensburg, NY 13669 (315) 393-6100 www.ogdensburg.org

#### **Town of Canton** 60 Main Street Canton, NY 13617 (315) 386-3735 www.cantonnewyork.us



**Town of Clifton** 7171 St. Highway 3 PO Box 684 Cranberry Lake, NY 12927 315-848-2915 townofcliftonny.org

**Town of De Kalb** 2907 County Route 17 De Kalb Junction, NY 13630 (315) 347-3331 townofdekalb.org

**Town of Fine** 4078 State Highway 3 Star Lake, NY 13690 (315) 848-3121 townoffine.org

**Town of Edwards** 161 Main Street Edwards, NY 13653 edwardsny.org

#### **Town of Gouverneur** 1227 US Highway 11 Gouverneur, NY 13642

Gouverneur, NY 13642 (315) 287-2340 www.gouverneurny.com

swegatchie River BLUEWAY TRAIL

**Town of Oswegatchie** 51 State Street Heuvelton, NY 13654 (315) 344-2400 townofoswegatchie.org

**Village of Gouverneur** 33 Clinton Street Gouverneur, NY 13642 (315) 287-1720 www.villageofgouverneur.org

#### Village of Harrisville

5959 Old State Road Ext, Joint Town of Diana-Village of Harrisville Office Building Harrisville, NY 13648 (315) 543-2215 villageofharrisvilleny.org

#### Village of Heuvelton

51 State Street Heuvelton, NY 13654 (315) 344-2214 www.heuveltonny.com

**St. Lawrence County** County Courthouse 48 Court Street Canton, NY 13617 - 1169 www.co.st-lawrence.ny.us

# Hospitals

#### **Claxton-Hepburn Medical Center** 214 King Street

Ogdensburg, NY 13669 (315) 393-3600 claxtonhepburn.org

#### **Clifton Fine Hospital**

Star Lake, NY (315) 848-3351 www.cliftonfinehospital.com

#### Gouverneur Hospital

77 W Barney Street Gouverneur, NY 13642 (315) 287-1000 gvnrhospital.org

# Places to Stay

## **Bed & Breakfasts**

Kilbourn House 90 Main Street Harrisville, NY 13648 (315) 543 2008 kilbourn@gisco.net

#### Lawrence Manor

214 East Main Street Gouverneur, NY 13642 (315) 287-1640 donna@lawrencemanor.com www.lawrencemanor.com

#### Oswegatchie River Cliff House

770 Peabody Road Gouverneur 13642 NY (315) 286-4847 lehmer@peoplepc.com www.oswegatchierivercliffhouse. com

#### Packbasket Adventures

12 South Shore Road Ext. Wanakena, NY 13695 (315) 848-3488 www.packbasketadventures.com

#### Sherman Inn

615 Franklin Street Ogdensburg NY 13669 (315) 713-4672 john@shermaninnbandb.com www.shermaninnbandb.com

Way Back In 247 Proctor Avenue Ogdensburg, NY 13669 (315) 393-3844 Info@WayBackInBB.com www.waybackinbb.com

#### White Pillars Lodging

395 Old State Road Canton, NY 13617 (315) 386-2353 info@whitepillars.com www.whitepillars.com

## Campgrounds

**Camper's Village** 7136 Route 3 Cranberry Lake, NY 12927 (315) 848-2501 warob@northnet.org

### Cranberry Lake State Campground

243 Lone Pine Road Cranberry Lake, NY 12927 (315) 848-2315 www.dec.ny.gov/ outdoor/24460.html

#### Eel Weir State Park

RD #3 Ogdensburg, NY 13669 nysparks.com/parks/121/ details.aspx

#### Yellow Lake Camp Site

210 County Route 10 Oxbow, New York (315) 287-3473 www.facebook.com/Yellow-Lake-Camp-Site-314906001396

## Hotels

#### **Clearview Motel**

1162 US Highway 11 Gouverneur, NY 13642 (315) 287-2800 info@theclearviewmotel.com www.the-clearview.com

#### **Cranberry Lake Lodge**

7202 State Highway 3 Cranberry Lake, NY 12927 (315) 848-3301 cranberrylklodge@aol.com www.cranberrylakelodge.com

#### **Cranberry Lake Stone Manor**

7179 State Highway 3 Cranberry Lake, NY 12927 (315) 848-2678 twyman17@slic.com www.cranberrylakestonemanor. com

#### Wishing Wells Motel

1200 New York Avenue Ogdensburg, NY 13669 (315) 393-6309 booking@wishingwellsmotel. com www.wishingwellsmotel.com

## Restaurants

## Ogdensburg

**Big Cheese Pizza** Seaway Shopping Center 701 Canton Street Ogdensburg, NY 13669 (315) 393-9101 www.bigcheesepizzany.com

#### **Burger King**

732 Canton Street Ogdensburg, NY 13669 (315) 393-2960 www.bk.com

#### **Buster's Sports Bar**

1130 Patterson St Ogdensburg, NY 13669 (315) 393-3545 busterssportsbarny.com

#### **Busy Corner Cafe**

234 Ford St Ogdensburg, NY 13669 (315) 394-2233 info@busycornercafe.com www.busycornercafe.com

#### Chick's Pizzeria

1608 Ford St Ogdensburg, NY 13669 (315) 393-7700

### China Star Chinese Restaurant

2981 Ford Street Ext. Ste. 3 Ogdensburg, NY 13669 (315) 393-7733

#### Club 1812

101-113 Lake Street Ogdensburg, NY 13669 (315) 393-9090 www.club1812.com

#### **Corner Deli**

828 Morris St Ogdensburg, NY 13669 (315) 393-2271 bills@ordercornerdeli.com www.ordercornerdeli.com

#### **Dixie Lee Fried Chicken**

432 State Street Ogdensburg, NY 13669 (315) 393-1231

#### Donut King Restaurant

Seaway Shopping Center 715 Canton Street Ogdensburg, NY 13669 (315) 393-7631

#### **Fish'er Chips**

608 Ford Street Ogdensburg, NY 13669 (315) 393-3474

#### **Freight House Restaurant** 20 Market St Ogdensburg, NY 13669

(315) 393-9088 www. thefreighthouserestaurant.com

#### **Gilbert Greens Country Club** 350 Taylor Road Ogdensburg, NY 13669 (315) 344-7620 www.facebook.com/

GilbertGreensCountryClub

#### **Jreck Subs**

2900 Ford Street Ogdensburg, NY 13669 (315) 393-8443

49 Main Street Ogdensburg, NY 13669 (315) 393-2463

www.jrecksubs.com

#### Little Italy Pizzeria

900 State Street Ogdensburg, NY 13669 (315) 713-0000

#### McDonald's

1133 Patterson Street Ogdensburg, NY 13669 (315) 393-7716 www.mcdonalds.com

#### **My Oriental Buffet**

1000 Linden Street Ogdensburg, NY 13669 (315) 393-9393 myorientalbuffet.com

#### Nadine's Ice Cream

1515 Ford St Ogdensburg, NY 13669 (315) 394-6821 www.facebook.com/ NadinesIceCream

#### **Phillip's Diner**

415 Ford St Ogdensburg, NY 13669 (315) 393-9738 www.phillipsdiner.com



**Phoenix on the Bay** 1702 Ford Street Ogdensburg, NY 13669 (315) 394-0678 www.thephoenixonthebay.com

**Pizza Hut** 1010 Patterson St Ogdensburg, NY 13669 (315) 393-1927 order.pizzahut.com

**Smuggler's Cafe** Located at Hosmer's Marina 54 East River Street Ogdensburg, NY 13669 (315) 393-3324 hosmersmarina.com/Services/ Smugglers/smugglers\_menu.pdf

**Subway** 1111 Champlain Street Ogdensburg, NY 13669 (315) 393-8303 www.subway.com

#### The Dirty Gringo

109 Main Street Ogdensburg, NY 13669 (315) 713-8151 www.dirtygringonny.com

#### The Place

1612 Ford St Ogdensburg, NY 13669 (315) 393-3080 www.theplaceny.net

#### The Sandwich Warehouse

601 Canton Street Ogdensburg, NY 13669 (315) 713-4051 www.facebook.com/Sandwich-Warehouse-321650111347537

**Tim Hortons** 1111 Champlain Street Ogdensburg, NY 13669 (315) 393-8302 www.timhortons.com

**Vinn's Tavern** 627 Proctor Avenue Ogdensburg, NY 13669 (315) 393-9767

### Heuvelton

**Doug's Tavern** 36 State Street Heuvelton, NY 13654 (315) 344-7355

Heuvelton Deli 4787 NY-812 Heuvelton, NY 13654 (315) 344-7039

P&J's Riverside Deli

108 State St Heuvelton, NY 13654 (315) 344-2399 pnjheuvelton.weebly.com P&J's Riverside Deli located along the Oswegatchie River in Heuvelton.

### De Kalb

Silver Leaf Diner 3231 US Highway 11 De Kalb Junction, NY 13630 (315) 347-1058

#### The Dresden Plate

4342 US Highway 11 De Kalb Junction, NY 13630 (315) 302-4075 www.facebook.com/The-Dresden-Plate-Dekalb-Jct-NY-1112527232096233

### Gouverneur

**Casablanca Restaurant** 413 E Main Street Gouverneur, NY 13642 (315) 287-3120

Chili Dogz

137 W Main Street Gouverneur, NY 13642 (315) 287-2928 www.facebook.com/Chili-Dogz-497321053627021

**Dashnaw's Pizzeria** 174 E Main Street Gouverneur, NY 13642 (315) 287-9464

#### **Gentry's Clam Cove**

962 US Highway 11 Gouverneur, NY 13642 (315) 287-4231 www.facebook.com/Gentrys-Clam-Cove-111450212232457

#### **Jreck Subs**

148 E Main Street Gouverneur, NY 13642 (315) 287-4448 www.jrecksubs.com

## 34

#### Jumbo's Diner

2-4 Clinton Street Gouverneur, NY 13642 (315) 287-9895

#### Mullin's

1180 A US Highway 11 Gouverneur, NY 13642 (315) 287-0063 www.mullinscatering.com

#### New York Pizzeria

83 East Main Street Gouverneur, NY 13642 (315) 287-0888 (315) 287-0889 www.thebestpizza.net

#### **Oswegatchie Coffee Company**

117 E Main St Gouverneur, NY 13642 (315) 287-0704 www.facebook.com/ Oswegatchie-Coffee-Company-378039572388175

#### Subway

238 W Main Street Gouverneur, NY 13642 (315) 287-4900 www.subway.com

## Edwards & Harrisville

**Conlin's Hometown Bakery** 8207 Main St. Harrisville, NY 13648 (315) 543-2050

#### Last Lap

166 Main St Edwards, NY 13635 (315) 562-3801 www.facebook.com/The-Last-Lap-223750594311419

#### MonJa

8204 Main St Harrisville, NY 13648 (315) 537-5012 www.facebook.com/ MonJaRestaurant

#### Pastamore Pizzeria

8214 Main St Harrisville, NY 13648 (315) 543-2112 www.facebook.com/Pastamore89

#### Village Inn

8208 Main St Harrisville, NY 13648 (315) 543-9382

## **Cranberry Lake**

**Coffee Fever** 4239 State Highway 3 Star Lake, NY 13690 (315) 848-4166 www.facebook.com/ CoffeeFeverADK/

#### **Cranberry Lake Stone Manor**

7179 State Highway 3 Cranberry Lake, NY 12927 (315) 848-2678 twyman17@slic.com www.cranberrylakestonemanor. com

**Hillside Diner** 3368 State Highway 3 Oswegatchie, NY 13670

#### **Pine Cone Grill**

68B Ranger School Road P.O. Box 66 Wanakena, NY 13695 (315) 848-2121 info@pineconegrill.com www.suziethaller.com

#### Twin Lakes Hotel

4155 State Highway PO Box 171 Star Lake, NY 13690 (315) 848-2291 twinlakes@slic.com

# Shops

## **Convenience Stores**

**Bakers Groceries** 1749 State Highway 58 Edwards, NY 13635 (315) 562-2900

#### Nice & Easy Grocery Shoppe

4228 NY-3 Star Lake, NY 13690 (315) 848-2079

812 NY-3 Harrisville, NY 13648 (315) 543-7618

238 W Main Street Gouverneur, NY 13642 (315) 287-4900

1117 New York Avenue Ogdensburg, NY 13669 (315) 393-3300

301 Champlain Street Ogdensburg, NY 13669 (315) 393-4444

niceneasy.com



**OxBow Country Store** 37451 County Rd 25 Antwerp, NY 13608 (315) 287-0571

#### **Stewart's Shop** 242 E Main Street Gouverneur, NY 13642 (315) 287-1820

88 N State Street Heuvelton, NY 13654 (315) 344-6439

703 Ford Street Ogdensburg, NY 13669 (315) 393-3581

stewartsshops.com

#### 7-Eleven

130 E Main Street Gouverneur, NY 13642 (315) 287-2654 7-eleven.com

## **Dollar Stores**

#### Dollar General

124 W Main Street Gouverneur, NY 13642 (315) 287-2059

7669 NY-68 Ogdensburg, NY 13669 (315) 393-5144

dollargeneral.com

**Dollar Tree** 2981 Ford Street Extension, Ogdensburg, NY 13669 (315) 393-1271 www.dollartree.com

**Family Dollar** 345 E Main Street Gouverneur, NY 13642 (315) 287-0357

701 Canton Street Seaway Shopping Center Ogdensburg, NY 13669 (315) 394-3817

familydollar.com

## **General Stores**

**Chapin's Country Market** 

102 Canton Street Rensselaer Falls, NY 13680 (315) 344-1257

#### **Chuck's Market**

8209 Main Street Harrisville, NY 13648 (315) 543-2790 www.facebook.com/ ChucksMarket Pickens General Store located in a beautifully restored historic building in Heuvelton.

#### **Pickens General Store**

83 State Street Heuvelton, NY 13654 (315) 344-7950 www.pickensgeneral.org

#### U-B's Mercantile / Espresso & Bakery

3386 State Highway 3 Oswegatchie, NY 13670 (315) 848-2758 www.facebook. com/U-Bs-Espresso-Bakery-401433803252103

#### Walmart

3000 Ford Street Extension, Ogdensburg, NY 13669 (315) 394-8990 walmart.com

## **Grocery Stores**

Aldi

1101 Park Street Ogdensburg, NY 13669 (855) 955-2534 aldi.us

#### **Padgetts IGA**

4145 State Highway 3 Star Lake, NY 13690 Phone: (315) 848-2712 www.padgetts.iga.com

#### **Price Chopper**

389 E Main Street Gouverneur, NY 13642 (315) 287-4200

2981 Ford Street Extension #9 Ogdensburg, NY 13669 (315) 393-7153

www.pricechopper.com



210 W Main Street Gouverneur, NY 13642 (315) 287-1451

Seaway Shopping Center 701 Canton Street Ogdensburg, NY 13669 (315) 394-6230

save-a-lot.com

**Wood Family Grocery** 164 Main Street Edwards, NY 13635 (315) 562-3307

## Liquor Stores

**Adirondack Liquors** 3386 NY-3 Star Lake, NY 13690 (315) 848-2904

**Beasley's Liquor & Wine** 16 William Street Gouverneur, NY 13642 (315) 287-1542

#### **Bonaparte Wine & Spirits**

7790 State Route 3 Harrisville, NY 13648 (315) 543-7535 www.facebook.com/Bonaparte-Wine-Spirits-315-543-7535-183785035042945

#### **Duty Free Americas 290**

102 Bridge Approach Rd, Ogdensburg, NY 13669 (315) 393-0480 dutyfreeamericas.com



Kinney Drugs offices and the Primitive Peddler both located along Gouverneur's walkable, park-lined Main Street.

**Gerry's Spirits Inc** 1143 Patterson Street Ogdensburg, NY 13669 (315) 393-1450

**Mc Allisters Liquors & Wines** 213 Rensselaer Street Rensselaer Falls, NY 13680 (315) 344-4144

**Nick's Liquor Store** 1310 Ford Street Ogdensburg, NY 13669 (315) 393-6691

#### Scholette's Liquor Store 1000 Linden Street Ogdensburg, NY 13669 (315) 393-0415

## Pharmacies

Adirondack Pharmacy 4057 NY-3 Star Lake, NY 13690 (315) 848-3784 adirondackpharmacy.com

**Bonaparte Pharmacy, LLC** 8210 Main Street Harrisville, NY 13648 (315) 537-5032 bonapartepharmacy.com

#### Kimro's Medicine Place

511 State Street Ogdensburg , NY 13669 (315) 393-6290 www.facebook.com/ Kimros-Medicine-Place-112965252074833

#### **Kinney Drugs**

371 E Main Street Gouverneur, NY 13642 (315) 287-2900

520 E Main Street Gouverneur, NY 13642 (315) 287-3601

700 Canton Street Ogdensburg, NY 13669 (315) 393-2440

secure.kinneydrugs.com

#### RiteAid

908 State Street Ogdensburg, NY 13669 (315) 393-1714 riteaid.com

## **Specialty Stores**

#### **Bonaparte Candle & Gifts**

7790 State Route 3 Harrisville, NY 13648 (315) 543-7535 www.facebook.com/Bonaparte-Candle-Gifts-177429323656/

#### **Collers Maple Products**

391 Pooler Road De Kalb Junction, NY 13630 (315) 347-1899 collersmaple.com

#### Fobare's Fruits & Fort Applewood

180 Johnson Road Rensselaer Falls, NY 13680 (315) 344-1207 fobaresfruits.com

#### Harrisville Flea Market

7815 State Route 3 Harrisville, NY 13648 (315) 543-2565 www.facebook.com/Harrisville-Flea-Market-440621759312340

#### **Old General Store Antiques**

4352 US-11 De Kalb Junction, NY 13630 (315) 347-1340 oldgeneralstoreantiques.com

#### **Orebed Maple Sugar Shack**

503 Orebed Road De Kalb Junction, NY 13630 (315) 347-3415 orebedmaplesugarshack.com

#### Oxxshire Creamery & Specialty Foods

4631 County Route 17 Rensselaer Falls, NY 13680 (315) 486-1358 www.oxxshire.com

> Farm market and family activities at Fobare's Fruits & Fort Applewood of Rensselaer Falls

#### The Primitive Peddler

49 East Main Street Gouverneur, NY 13642 (315) 528-3778 www.theprimitive-peddler.com

#### Wicks Maple Products

7780 State Route 3 Harrisville, NY 13648 (315) 543-2159

## **Sporting Goods Stores**

#### **Deep Down Divers**

7 E Main Street Gouverneur, NY 13642 (315) 287-0959 deepdowndivers.com

#### **Olympia Sports**

2981 Ford Street Extension # 1, Ogdensburg, NY 13669 (315) 393-1268 olympiasports.net

#### **TNT Tackle**

1572 NY-58 Edwards, NY 13635 (315) 562-8265

# **Tourism Websites**

#### **Camping Reservations Site**

For reservations for New York State Parks including Cranberry Lake State Park.

newyorkstateparks. reserveamerica.com

#### **Cranberry Lake 50**

For trail and other information regarding the Clifton-Fine area. Cranberrylake50.org

I Love NY www.iloveny.com

#### New York State Department

of Environmental Conservation (DEC) For information regarding state parks, forests and wild areas.

www.dec.ny.gov

**Official Adirondack Region Website** visitadirondacks.com



